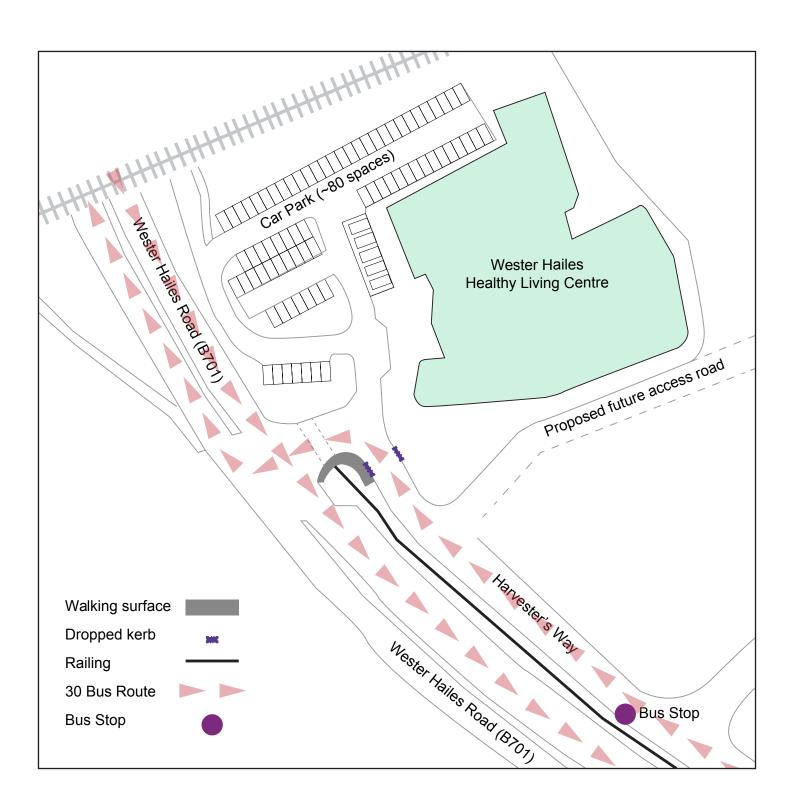
Wester Hailes Healthy Living Centre Existing Transport Access

Bus access (both directions) from Harvester's Way: 135m (450ft)

Pavement not adapted for wheelchair users and prams

No road marking showing pedestrians crossing



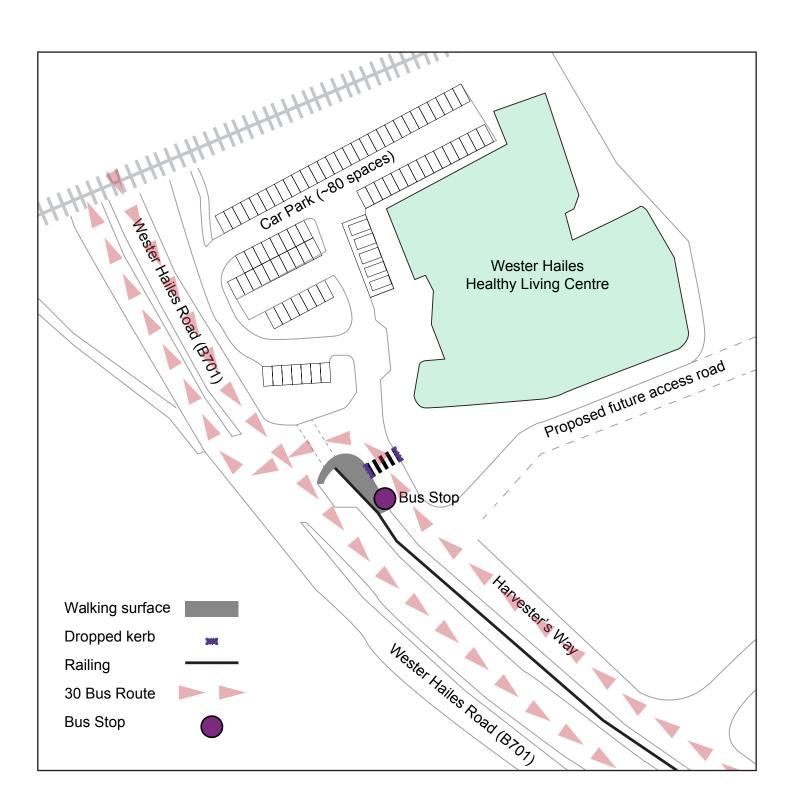
Wester Hailes Healthy Living Centre Proposal 1

Move & improve bus stop on Harvester's Way

Bus access (both directions) from Harvester's Way: 50m (170ft)

Extend existing pavement for wheelchair users and prams

Road marking showing pedestrians crossing



Wester Hailes Healthy Living Centre Proposal 2

Move & improve bus stop on Harvester's Way

New bus stop on Wester Hailes Road

Bus access (towards city centre) from Harvester's Way: 50m (170ft)

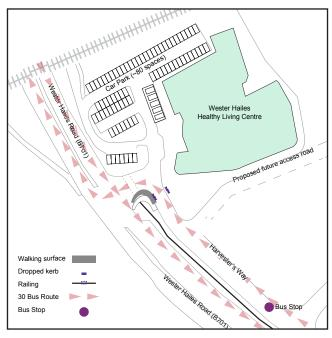
Bus access (from city centre) from Wester Hailes Road: 55m (190ft)

Extend existing pavement for wheelchair users and prams

Road marking showing pedestrians crossing



Wester Hailes Healthy Living Centre

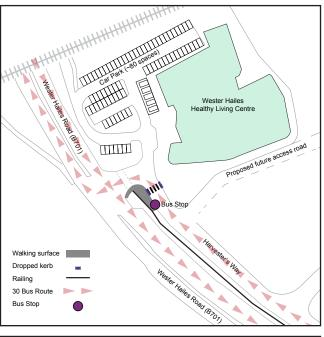


EXISTING ACCESS

Bus access (both directions) from Harvester's Way: 135m (450ft)

Pavement not adapted for wheelchair users and prams

No road marking showing pedestrians crossing



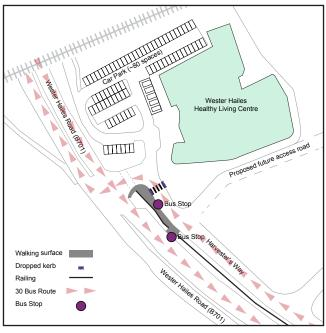
PROPOSAL 1

Move & improve bus stop on Harvester's Way

Bus access (both directions) from Harvester's Way: 50m (170ft)

Extend existing pavement for wheelchair users and prams

Road marking showing pedestrians crossing



PROPOSAL 2

Move & improve bus stop on Harvester's Way New bus stop on Wester Hailes Road

Bus access (towards city centre) from Harvester's Way: 50m (170ft)

Bus access (from city centre) from Wester Hailes Road: 55m (190ft)

Extend existing pavement for wheelchair users and prams

Road marking showing pedestrians crossing